

The VERTIKATOR Field Campaign in the Loisach Valley

U. Corsmeier², H. Giehl¹, S. Kreipl¹, O. Reitebuch³, T. Trickl¹

¹Forschungszentrum Karlsruhe, IMK-IFU, Kreuzeckbahnstr.19, D-82467 Garmisch-Partenkirchen ²Forschungszentrum Karlsruhe, IMK, Hermann-von-Helmholtz-Platz 1, D-76344 Eggenstein-Leopoldshafen ³DLR, Institut für Physik der Atmosphäre, Postfach 1116, D-822230 Weßling

July 8, 2002

Motivation

- Understanding of the local vertical aerosol distributions in view of EARLINET
- Understanding of the efficient vertical transport above Alpine valleys
- Experimental input for improving the description of convection above complex terrain in meteorological models (e.g., in view of better precipitation forecasts)

Previous Knowledge

Lidar measurements in the Loisach valley and the Swiss Mesolcina valley have shown that the orographic wind system in and above Alpine valleys may transport boundary-layer (PBL) air to heights 1 to 1.5 km above neighbouring summit and ridge heights under conditions of moderate humidity (Carnuth et al., 2002, Carnuth and Trickl, 2000, Kreipl et al., 2001; see Figs. 1-4). In the morning, an up-valley flow forms ("valley wind") advecting air pollution from outside the valley which is exported from the PBL in the upper parts of the valley. A return flow may form above the PBL. In the deep Mesolcina valley (300 m to 3000 m a.s.l.) this return flow was partly channeled and, thus, rather independent of the synoptic wind direction. The export efficiency from the PBL was roughly 80 %. The measurements at IFU, in the shallower Loisach valley, the influence of the synoptic wind is more pronounced. Bimodal aerosol and ozone distributions in the afternoon (Figs. 4, 5) have been only observed for synoptic wind directions between east and south, with wind speeds less than 5 m/s. Although the interpretation of the upper part of the distribution by the formation of a return flow is obvious wind measurements had been missing.

VERTIKATOR Campaign

Between July 5 and 22, 2002, a field campaign devoted to "Alpine pumping" was carried out in a large area between the Loisach, Isar and Inn valleys as a part of the German VERTIKATOR project. Three research aeroplanes and the EARLINET aerosol lidars of IFU and MIM were operate. The IFU lidar measurements and concentrated on the Loisach valley (two aerosol lidars, at IFU and in the Murnauer Moos, see Fig. 6). Wind data were obtained from measurements onboard the FZK DO 128 aircraft and wind lidar measurements onboard the DLR Falcon. The IFU ultralight aircraft was flown in the Isar valley.

Here, preliminary results for July 8 and 9 are presented, first selected because of the pronounced differences in temporal evolution of the vertical distribution.

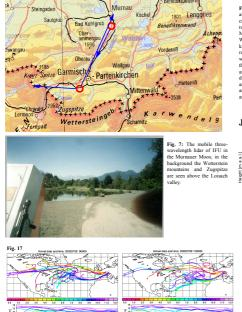
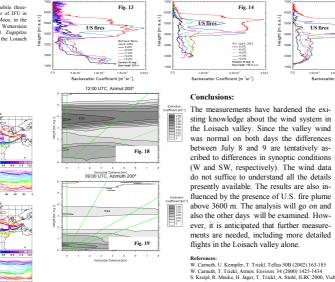


Fig. 6: Map around the circles mark two IFU lidar of the Baya Loisach vall the positions rs (IFU and M . 7). i.e ol lidar the aeros PBL may with the







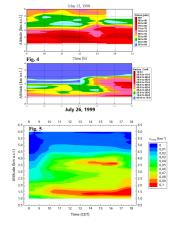
19

Fig. 1

Fig. 2

Fig. 4: Ozone a on May 13, 1998 similar b for th uth et al., 2002)

Fig. 5: Aerosol extinction U on July 26, 1999 valley wind advected after 9 side the



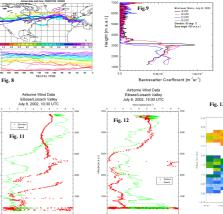



Fig. 10



Figs. 8, 17: FLEXTRA Figs 13, 21: DLR wind s; Figs. 9,10, 14-16, 18, 19: IF ts; Figs. 11,12, 20: DO 128 vert

US fire


60 60 100 150 160 210 240 270 580 50


Fig. 15 Fig. 20 Direction
Speed

IFU, July S

Conclusions

The measurements have hardened the existing knowledge about the wind system in the Loisach valley. Since the valley wind was normal on both days the differences between July 8 and 9 are tentatively ascribed to differences in synoptic conditions (W and SW, respectively). The wind data do not suffice to understand all the details presently available. The results are also influenced by the presence of U.S. fire plume above 3600 m. The analysis will go on and also the other days will be examined. However, it is anticipated that further measurements are needed, including more detailed flights in the Loisach valley alone.





Funding European Union: VOTALP, EARLINET German BMBF: AFS Lidar Network, VERTI-KATOR

